LOWER BRAZOS RIVER FLOODPLAIN PROTECTION PLANNING STUDY

Hempstead, Texas March 15, 2016

Reasons for the Study

- One of the fastest growing areas in the country
- * Hydrologic and hydraulic models/data are dated outside of Fort Bend County
- * Need for consistent modeling methodology across county boundaries
- Need to assess lower Brazos watershed from a comprehensive basinwide perspective (existing conditions and alternatives)
- * 10,000 square miles of uncontrolled drainage area







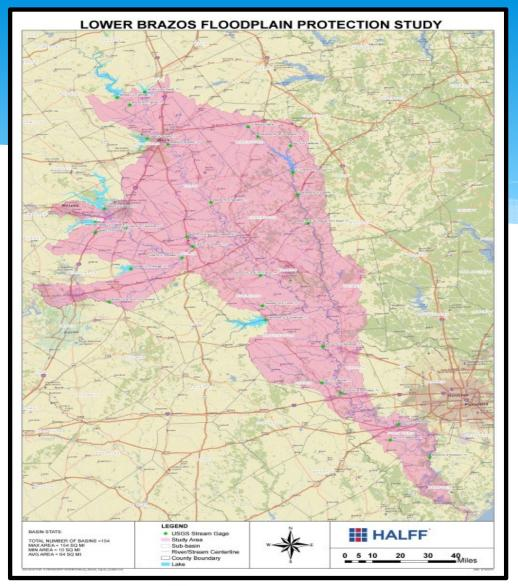
Goals of the Study

- Quantify existing flooding issues and flood damage reduction alternatives
- Update hydrologic and hydraulic data for the lower Brazos
 River (above Hempstead gauge to mouth across 5 counties)
- * Calibrate new models to historical events and provide flood volumes, flood depths, and flood durations
- Facilitate land use planning, emergency response, and sound floodplain management















Where are We Today?

- * 15 months into Phase I
- Phase II contract pending
- * Combine Phase I and Phase II into a single project moving forward with 1 final report
- * Basinwide hydrology is 95% complete (Nov. 2015 Meeting)
- * Hydraulics are in progress for Fort Bend and Brazoria Counties







Schedule

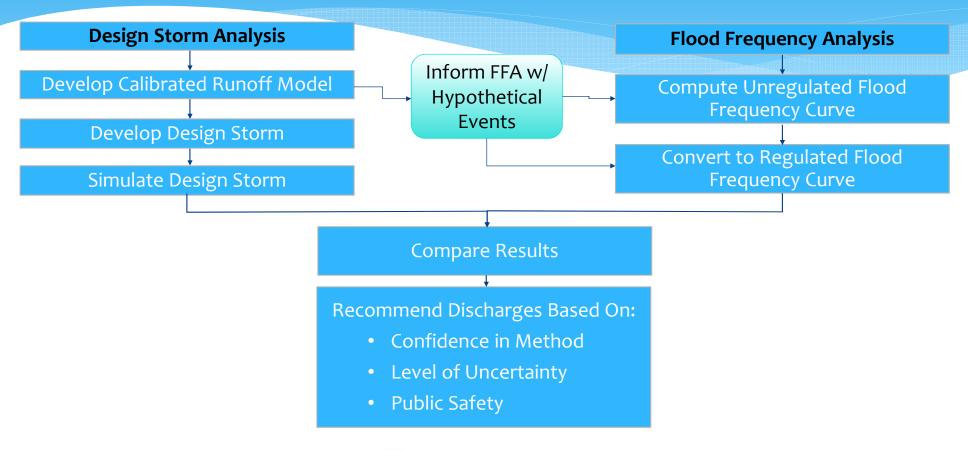
- * Phase II Field Surveys May 2016
- Phase II Terrain Development June 2016
- Finalize Hydrology October 2016
- * Hydraulics March 2017
- * Alternatives Formulation August 2017
- * Flood Damage Analysis Modeling November 2017
- Environmental Constraints Analysis January 2018
- Draft Report January 2018
- Final Report March 2018





Hydrologic Modeling Update

Hydrologic Modeling Methodology





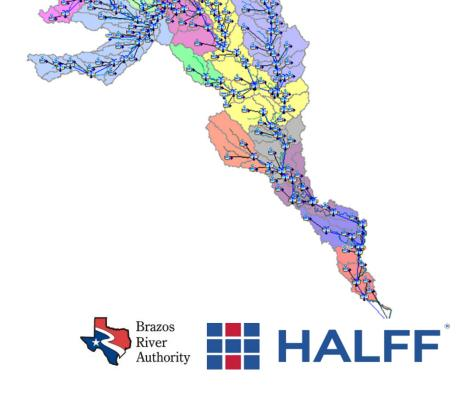




Hydrologic Model

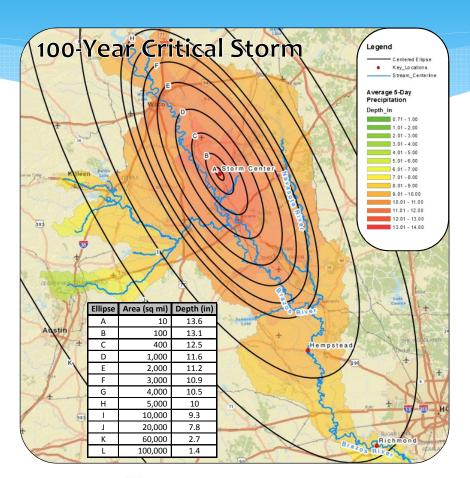
- * Base HEC-HMS Model
 - * 9,766 sq. mi. below 7 USACE reservoirs
 - * 154 sub-basins (63 sq. mi. avg. size)
 - * 114 routing reaches (over 1,240 river miles modeled)
- * Extensive Calibration
 - 17 Calibration Zones
 - * 8 Calibration Storms
 - UH and Routing Parameters





Design Storm Analysis

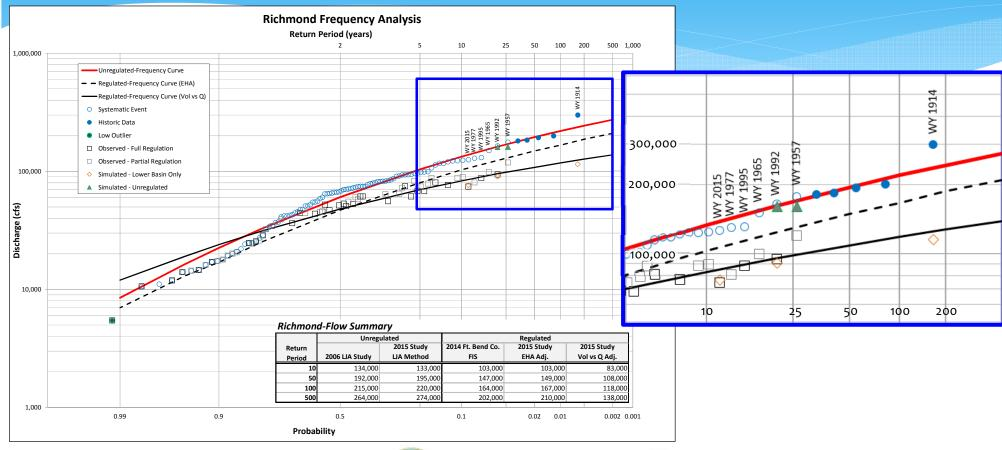
- Lower Brazos Critical Storm
 - Located near Hwy. 6 and 14
 - **Near Bremond**
 - Orientated 330° CW from N
 - Location and Orientation used for all frequencies
 - * Maximum 5-Day Depths







Flood Frequency Analysis









Conclusions

Return Period	2009 Waller Co. FIS Hempstead Discharge (cfs)	2015 Study Hempstead Discharge (cfs)	2014 Ft. Bend Co. FIS Richmond Discharge (cfs)	2015 Study Richmond Discharge (cfs)
10-year	110,000	107,000 (-3,000, -3%)	103,000	86,000 (-17,000, -17%)
50-year	182,473	148,000 (-34,473, -19%)	147,000	122,000 (-25,000, -17%)
100-year	206,962	170,000 (-36,962, -18%)	164,000	139,000 (-25,000, -15%)
500-year	260,000	223,000 (-37,000, -14%)	202,000	178,000 (-24,000, -12%)







Reasons for the Changes

- * Routing
- * Additional analyses in 2015 (design storm and gauge frequency analysis)
- * 1984 conversion of unregulated to regulated discharges for the frequency analysis

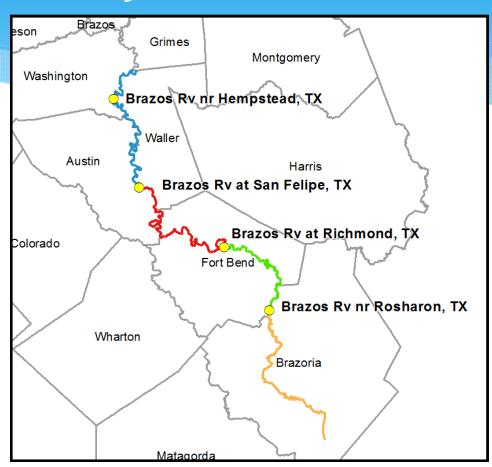




Hydraulic Modeling Update

Phase I & II Study Limits

- * Hydrology Calibration Updates
 - * Phase I
 - * Richmond to Rosharon
 - * Hempstead to San Felipe
 - * Phase II
 - * San Felipe to Richmond









Fort Bend Unsteady HEC-RAS

- Incorporate the Fort Bend 2015 HEC-RAS FIS Model
 - Reviewed the steady state model
 - Converted from steady state to unsteady model
 - * Calibrate to the 1991, 1998, 2007, 2010, 2013, and 2015 storm event from Richmond to Rosharon USGS Gages
 - Phase II will calibrate section in Fort Bend County from San Felipe to Richmond USGS Gages

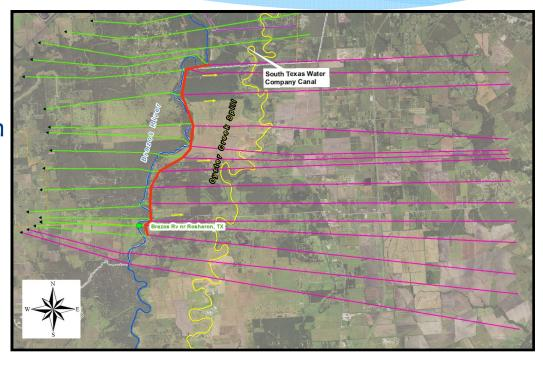






Fort Bend Steady State Mapping Issues

- * Overflow at US 90A and FM 359 to Pecan Grove Levee
- * Overflow from Fort Bend and Brazoria County Line at the South Texas Water Company Canal to the confluence location between Cow Creek and Brazos River
- Brazos River and Oyster Creek overflow at Flat Bank Creek and Sienna Plantation Diversion Channel









HEC-RAS Unsteady Calibration

- * Calibration involved adjusting the following parameters:
 - * Channel Manning's "n" Roughness Coefficient
 - * Overbank Manning's "n" Roughness Coefficient
 - Lateral Weir Adjustments (mainly for large flow events)
 - * Adjust weir coefficients





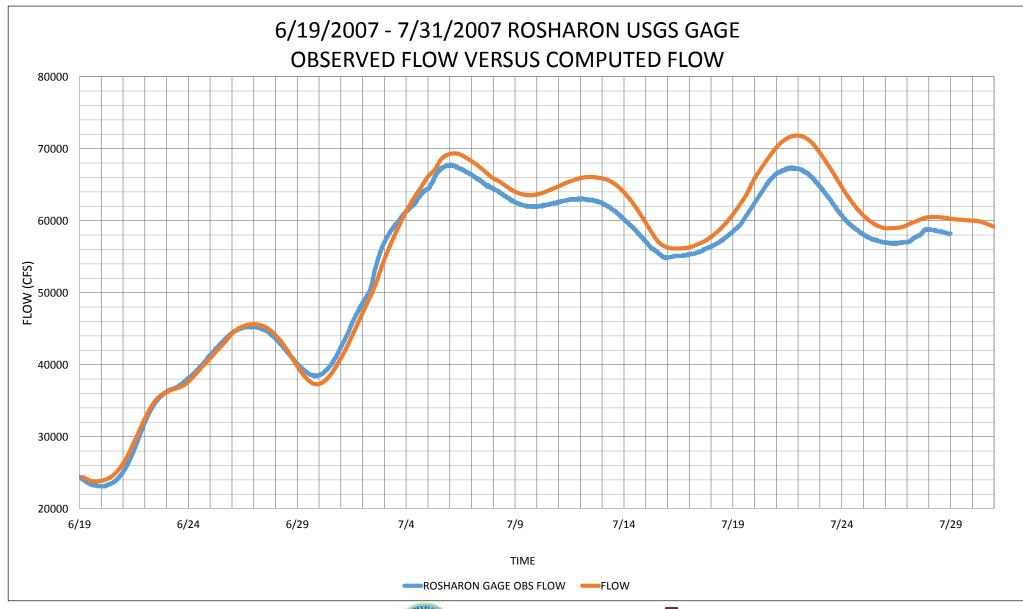
Low Flow Calibration Events

- * 4 Low Flow Events that are generally within the channel banks
 - * October 17, 1998 to November 1, 1998
 - * June 19, 2007 to July 31, 2007 (HW Marks at 8 Locations)
 - * September 1, 2010 to October 9, 2010
 - * October 12, 2013 to November 21, 2013





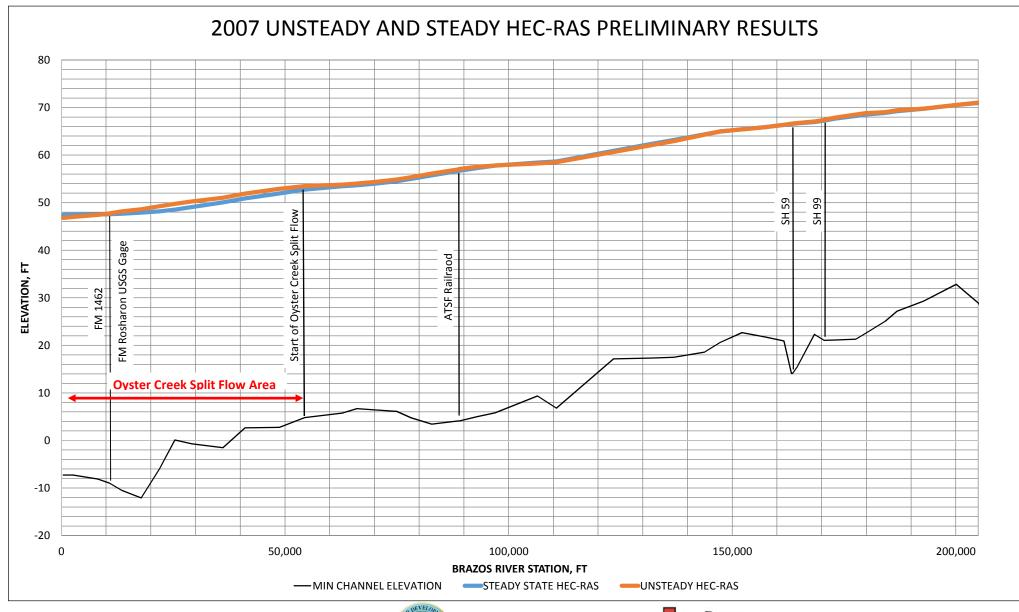








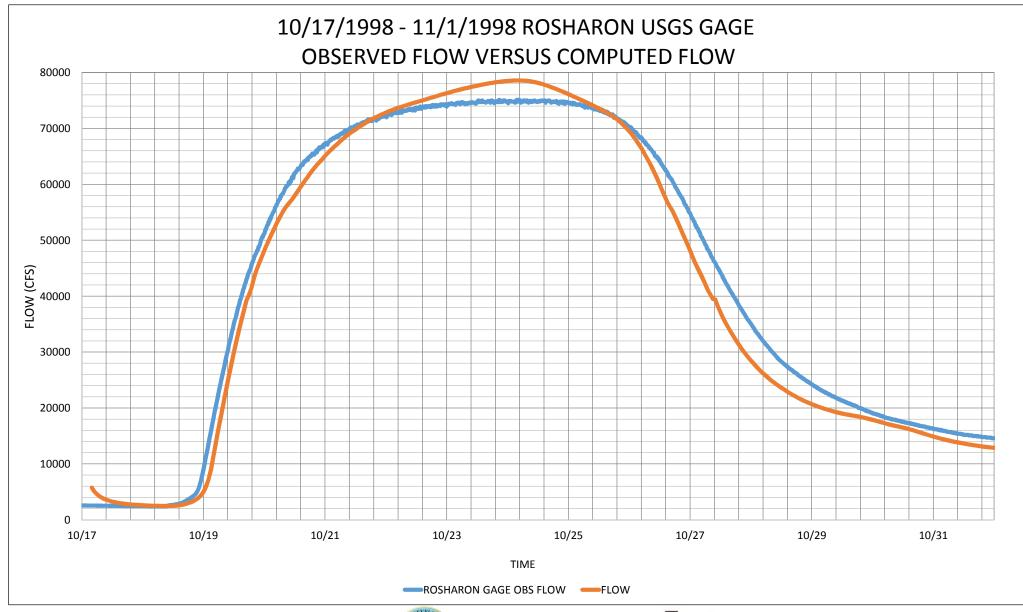






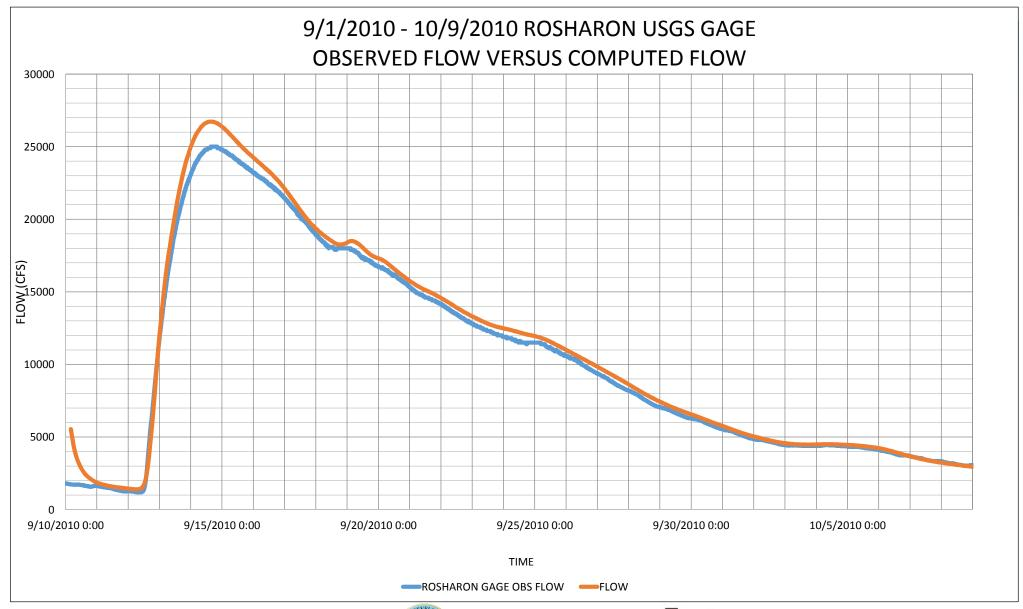








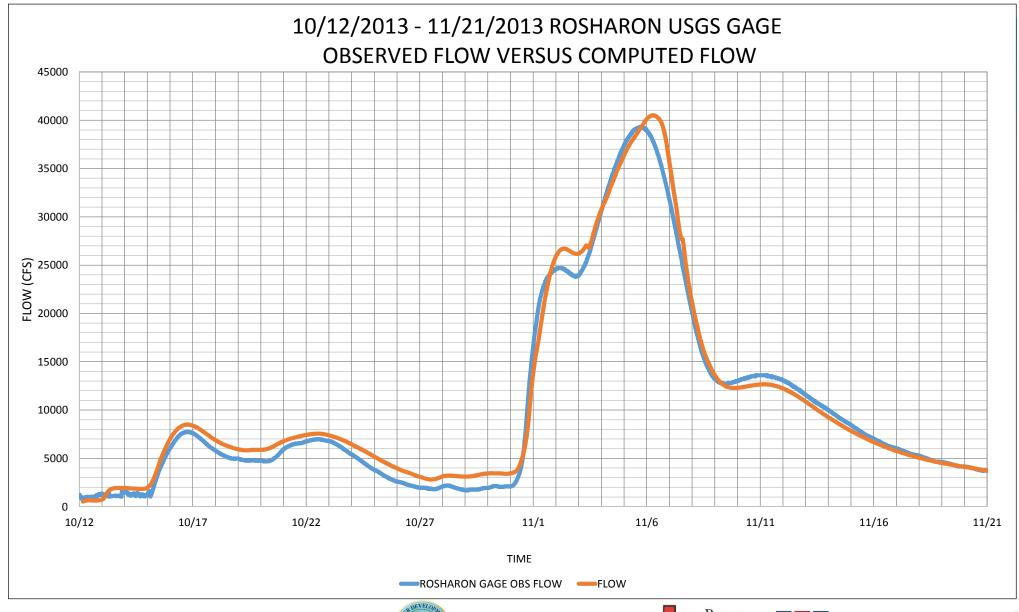














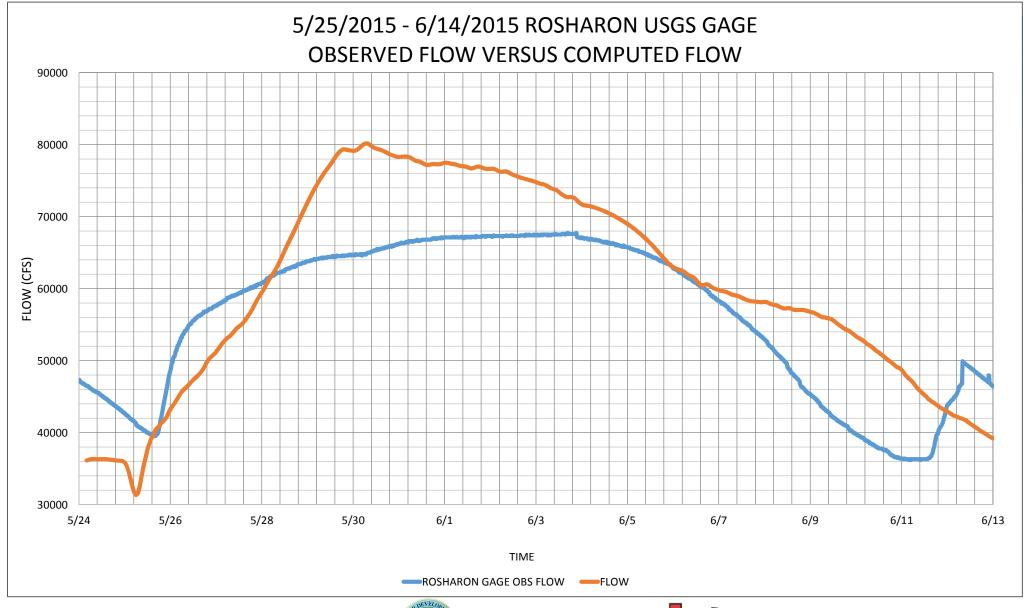


High Flow Calibration

- * 2 High Flow Events that spill out of the main channel banks
 - * May 25, 2015 to June 14, 2015
 - * December 21, 1991 to January 15, 1992

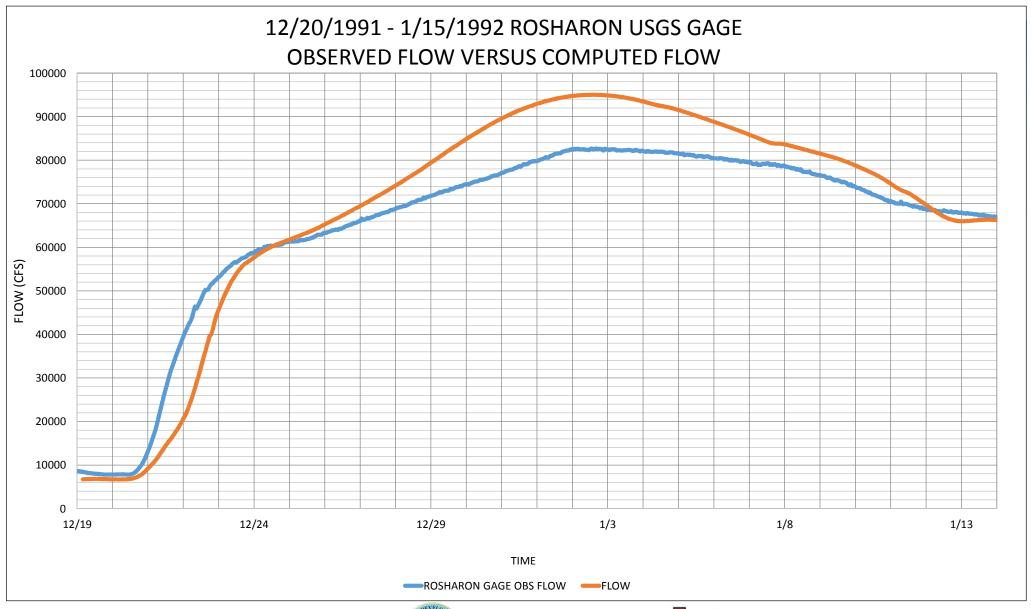








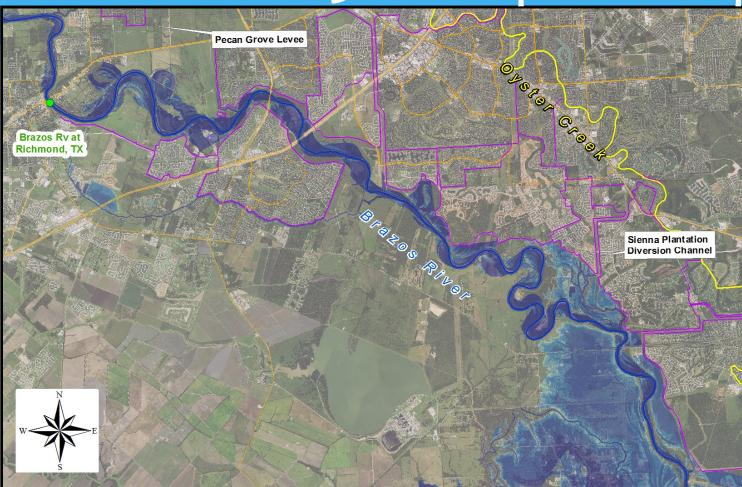








Fort Bend 2015 Floodplain Map



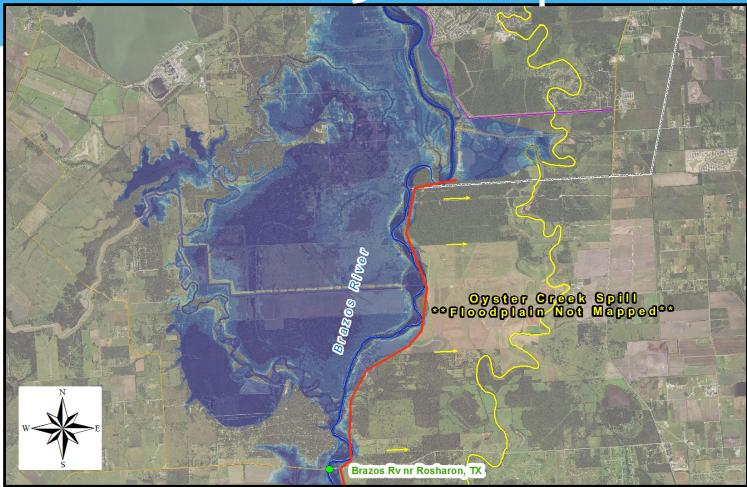
Preliminary Results







Fort Bend 2015 Floodplain Map

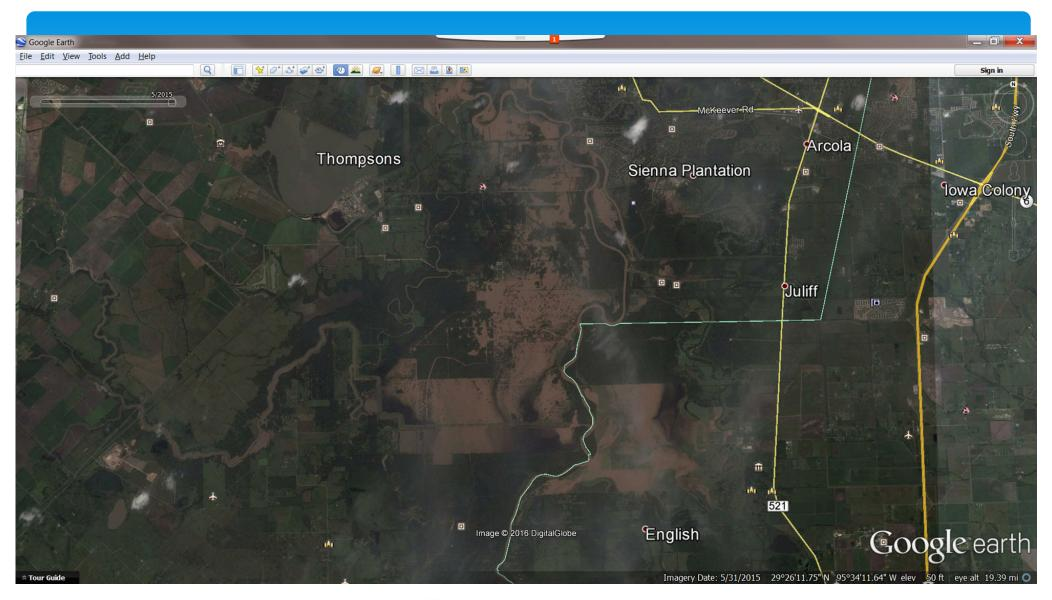


Preliminary Results















Hydraulic Models

- * Additional work is on-going to calibrate the spill to Oyster Creek
 - Ditch H Study by FNI soon to be completed
 - 2015 Google Earth Photos of the spill
 - * 2015 Drone Footage from the City of Sugar Land
 - * 2015 High Water Mark Surveys and Pictures
 - Developed a 2D Rough Model of the Oyster Creek Spill
- * Combining the Fort Bend and Brazoria models







Phase 1 Brazoria Unsteady HEC-RAS

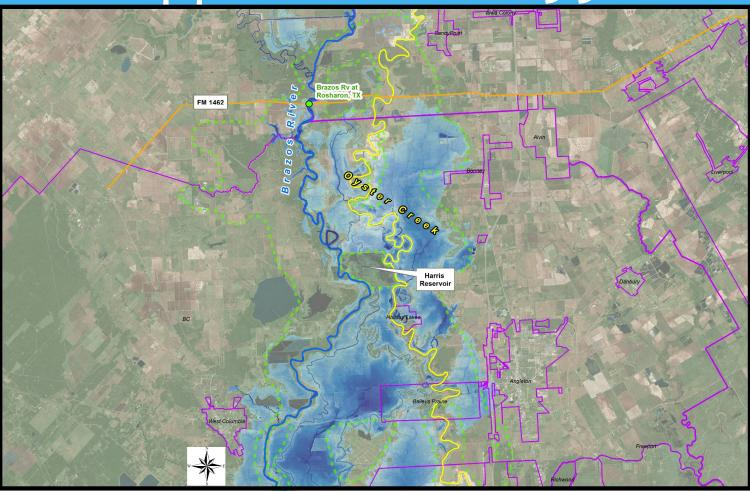
- Developed the Hydraulic Model
 - * Model Cross Sections
 - * Updated terrain data with survey data
 - Develop simulations with 1992 and 2015 flows
 - * Developed inundation mapping
 - * Continue calibration of model













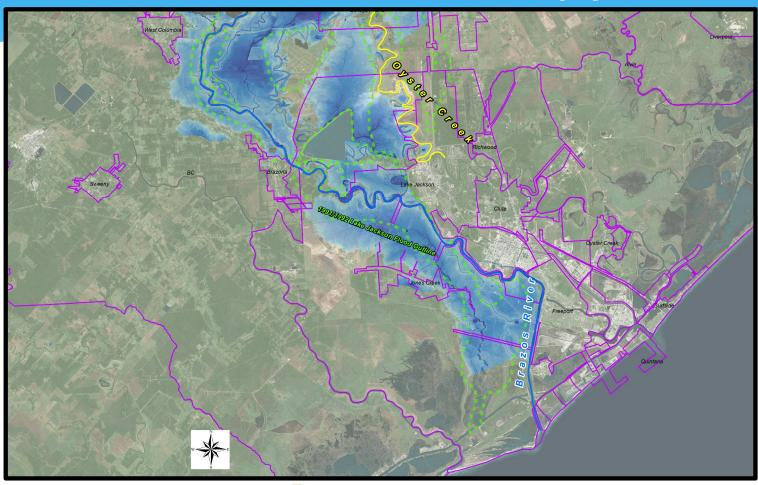
Preliminary

Results





Lower Brazoria 1992

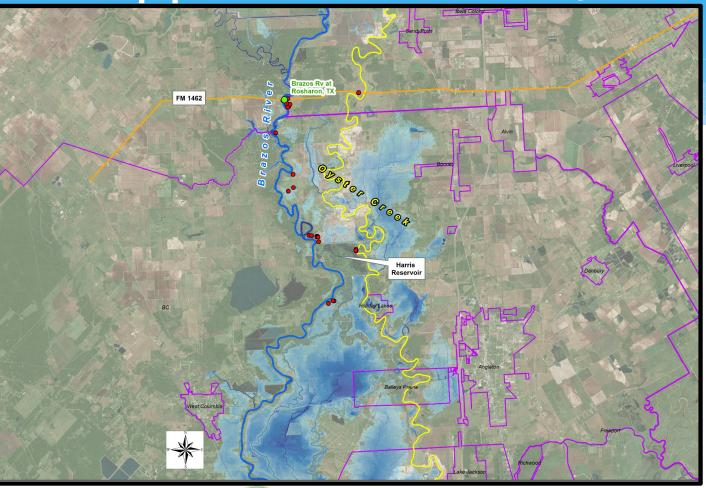


Preliminary Results









Preliminary Results









Photo provided by Steve Rosa









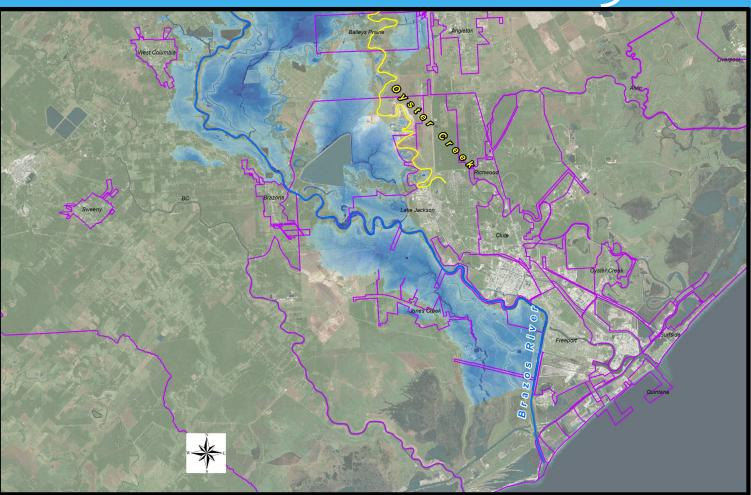
Photo provided by Steve Rosa







Lower Brazoria 2015



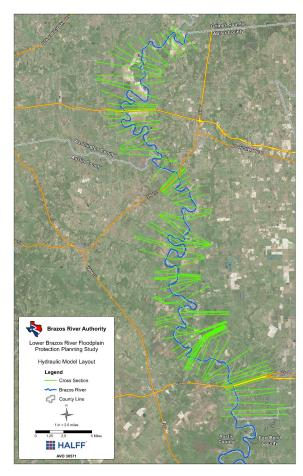
Preliminary Results





Phase 2 Unsteady HEC-RAS

- Develop the Hydraulic Model
 - * Obtain Survey
 - * Model Cross Sections
 - * Develop terrain data with survey data
 - * Calibration of model
 - * Develop inundation mapping







Questions?